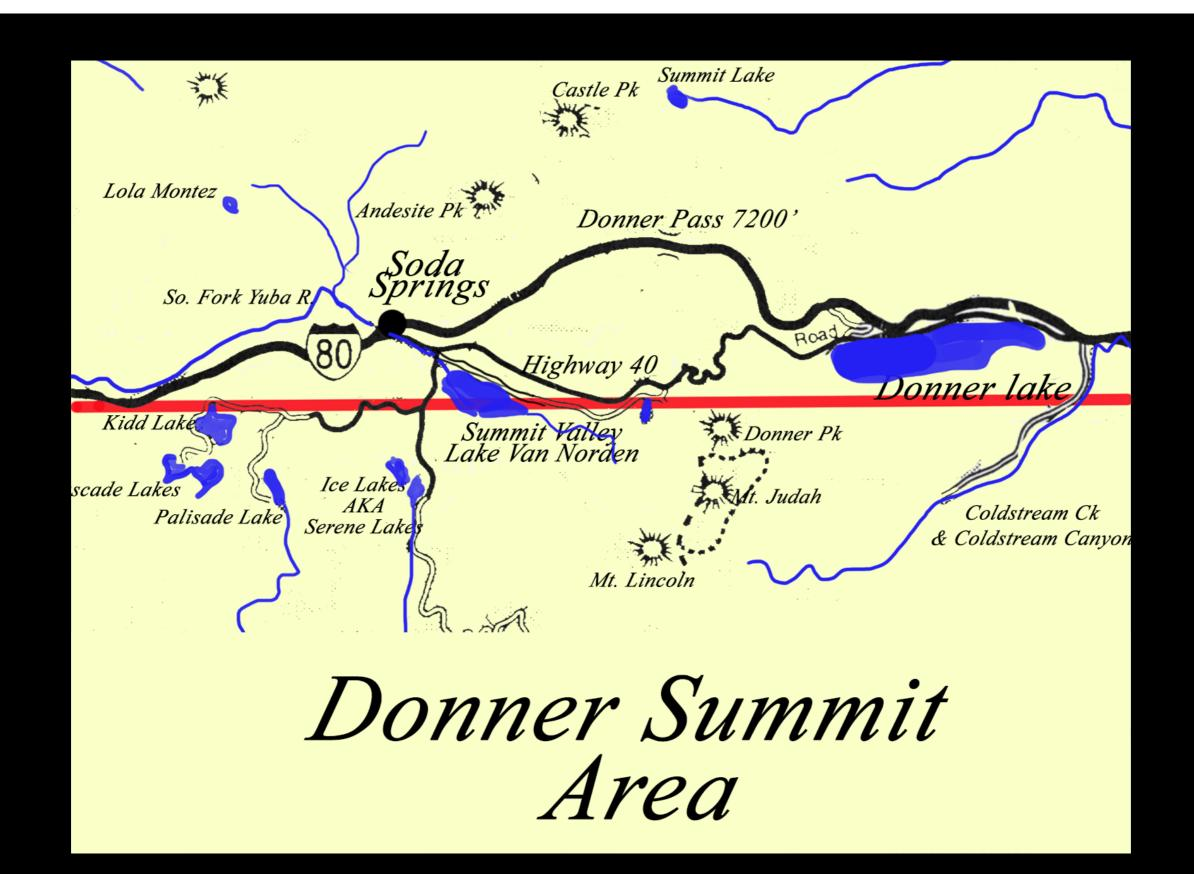
How Did We Get Here?



DSA hosting a meeting about Donner Summit





Summit Summit - 2006







AN ECONOMIC AND ENVIRONMENTAL VISION FOR DONNER

- 1. Recognize Donner Summit as a region of local, state, and global significance which must be protected for future generations.
- 2. Respect and maintain the rugged rural character and existing scale of Donner Summit communities
- 3. Focus commercial development on Old Highway 40 and in-Soda Springs
- 4. Preserve natural open spaces and scenic viewsheds.
- 5. Protect the lakes, wetlands, and meadows of Donner Summit.
- 6. Protect and improve the health of the North Fork American and the South Yuba River Watersheds.
- 7. Sustain and enhance the health and viability of our forests.
- 8. Maintain and improve regional air quality and limit greenhouse gas emissions.
- 9. Protect and enhance the region's present and future biological diversity
- 10. Invest in conservation to protect the region from the impacts of climate
- 11. Preserve, protect and enhance the region's cultural and historical resources.
- 12. Maintain quality of and access to passive recreation on the Summit where it is consistent with the well being of the environment.

ECONOMIC DEVELOPMENT STUDY FOR

SUMMIT AF

and Plann

2007

Prepared for: County of Nevada

This study was funded by State Community Development Block Grants Funds

June 2004


Prepared by:

Pacific Group 318 Lansdale Avenue, Suite C Millbrae, CA 94030 650-552-9488

in association with Synthesis Design Group







Soda Springs Area Plan

July 2016



Prepared by:

Nevada County Planning Department
in coordination with the
Donner Summit Area Association





DSA & Predecessors' Accomplishments

Annual Community Cleanups
July 3 Community Picnics
Area Plan Meetings

All Summit Survey 2007 Summit Summits I & II

Fire & Fire Prevention Seminar Soda Springs Redevelopment Project



DSA & Predecessors' Accomplishments

Community Prosperity Summit
Business Survey prior to Prosperity Summit
Conservation Assessment &
Planning Principles Seminar
Climate Change Workshop



DSA & Predecessors' Accomplishments Economic & Conservation Vision for Donner Summit

Zoning changes for Soda Springs

Community meeting re: RV park

Economic Guiding Principles drawn up



DSA & Predecessors' Accomplishments

Concert in the Tunnel

Meetings w/ski areas re: parking

Rural Design Workshop applic.

Residents' survey 2016


Construction of Donner Summit Hub & Dedication



And Then...

The Grants





Welcome – Donner Summit Historic Gateway – 2016/2017

Our First Grant

Phase I \$6,000

Phase II \$68,099



Our Second and Third Grants

Visitors' Center Feasibility Study: \$29,629 Design Component: \$115,000

Donner Summit Visitor Center Feasibility Study






DONNER SUMMIT


PUBLIC USE, TRAILS AND RECREATION FACILITIES PLAN

July 2021



Grant # 5 \$107,511





Grant # 6 \$87,690

Grant # 7 \$136,882





Grant #6 \$87,690

Grant # 7 \$136,882



Grant Funds Total: \$550,811

Matching funds req'd: \$55,000

Funds have leveraged hundreds of hours of volunteer and professional work

Grant Funds have leveraged almost \$150,000 in Contributions toward grant work projects



Many thanks to our partners:

Placer County

Nevada County

Sugar Bowl Resort

Donner Summit Historical Society

Serene Lakes Property Owners Association

Truckee Donner Land Trust

Soda Springs Mountain Resort

Boreal Mountain Resort

Nancy O Glass Gallery

United States Forest Service


Pacific Crest Trail Association

Donner Ski Ranch

Sierra Business Council

Tahoe Truckee Community Foundation





Link to Recreation Plan

https://donnersummit.squarespace.com/projects-information/2021/8/12/summit-summit-iii



